



REGIONALSPECIALISED METEOROLOGICALCENTRE-TROPICALCYCLONES,NEW DELHI TROPICAL CYCLONE ADVISORY

DEMS-RSMCSPECIAL TROPICAL CYCLONES NEW DELHI DATED 11.06.2023

FROM: RSMC -TROPICAL CYCLONES, NEW DELHI

TO: STORM WARNING CENTRE, NAYPYI TAW (MYANMAR)
STORM WARNING CENTRE, BANGKOK (THAILAND)
STORM WARNING CENTRE, COLOMBO (SRILANKA)
STORM WARNING CENTRE, DHAKA (BANGLADESH)
STORM WARNING CENTRE, KARACHI (PAKISTAN)
METEOROLOGICAL OFFICE, MALE (MALDIVES)
OMAN METEOROLOGICAL DEPARTMENT, MUSCAT (THROUGH RTH JEDDAH)
YEMEN METEOROLOGICAL SERVICES, REPUBLIC OF YEMEN (THROUGH RTH JEDDAH)
NATIONAL CENTRE FOR METEOROLOGY, UAE (THROUGH RTH JEDDAH)
PRESIDENCY OF METEOROLOGY AND ENVIRONMENT, SAUDI ARABIA (THROUGH RTH JEDDAH)
IRAN METEOROLOGICAL ORGANISATION, (THROUGH RTH JEDDAH)
QATAR METEOROLOGICAL DEPARTMENT (THROUGH RTH JEDDAH)

TROPICAL CYCLONE ADVISORY NO. 43 FOR NORTH INDIAN OCEAN (THE BAY OF BENGAL AND ARABIAN SEA) VALID FOR NEXT 120 HOURS ISSUED AT 2020 UTC OF 11.06.2023 BASED ON 1800 UTC OF 11.06.2023

SUB:EXTREMELY SEVERE CYCLONIC STORM "BIPARJOY" (PRONOUNCED AS "BIPORJOY") OVER EASTCENTRAL ARABIAN SEA

THE EXTREMELY SEVERE CYCLONIC STORM "BIPARJOY" (PRONOUNCED AS "BIPORJOY") OVER EASTCENTRAL ARABIAN SEA MOVED NORTHWARDS WITH A SPEED OF 5 KMPH DURING PAST 6-HOURS AND LAY CENTERED AT 1800 UTC OF TODAY, THE 11TH JUNE, 2023 OVER THE SAME REGION NEAR LATITUDE 18.9°N AND LONGITUDE 67.7°E, ABOUT 540 KM WEST OF MUMBAI (43057), 370 KM SOUTHWEST OF PORBANDAR (42830), 410 KM SOUTH-SOUTHWEST OF DEVBHUMI DWARKA (42731), 500 KM SOUTH-SOUTHWEST OF NALIYA (42631) AND 670 KM SOUTH OF KARACHI (PAKISTAN, 41780).

IT IS VERY LIKELY TO MOVE NEARLY NORTHWARD TILL 14^{TH} MORNING, THEN MOVE NORTH-NORTHEASTWARDS AND CROSS SAURASHTRA & KUTCH AND ADJOINING PAKISTAN COASTS BETWEEN MANDVI (GUJARAT,42729) AND KARACHI (PAKISTAN, 41780) DURING 0600-0900 UTC OF 15^{TH} JUNE AS A VERY SEVERE CYCLONIC STORM WITH MAXIMUM SUSTAINED WIND SPEED OF 125-135 KMPH GUSTING TO 150 KMPH.

Forecast track and intensity are given below:

1 orocact track and interiorly are given below:								
Date/Time(UTC)		Maximum sustained surface Category of cyclonic						
	(Lat. ⁰N/ long. ºE)	wind speed (Kmph)	disturbance					
11.06.23/1800	18.9/67.7	165-175 Gusting To 195	Extremely Severe Cyclonic Storm					
12.06.23/0000	19.2/67.7	160-170 Gusting To 190	Extremely Severe Cyclonic Storm					
12.06.23/0600	19.5/67.6	155-165 Gusting To 185	Very Severe Cyclonic Storm					
12.06.23/1200	20.0/67.5	145-155 Gusting To 175	Very Severe Cyclonic Storm					
12.06.23/1800	20.5/67.4	145-155 Gusting To 175	Very Severe Cyclonic Storm					
13.06.23/0600	20.9/67.3	140-150 Gusting To 165	Very Severe Cyclonic Storm					
13.06.23/1800	21.5/67.4	135-145 Gusting To 160	Very Severe Cyclonic Storm					
14.06.23/0600	22.1/67.6	130-140 Gusting To 155	Very Severe Cyclonic Storm					
14.06.23/1800	22.8/68.2	125-135 Gusting To 150	Very Severe Cyclonic Storm					
15.06.23/0600	23.4/68.9	105-115 Gusting To 125	Severe Cyclonic Storm					
15.06.23/1800	24.0/69.6	70-80 Gusting to 90	Cyclonic Storm					
16.06.23/0600	24.6/70.3	40-50 Gusting to 60	Depression					

AS PER INSAT 3D IMAGERY INTENSITY OF THE SYSTEM IS T 5.0/5.0. ASSOCIATED BROKEN LOW AND MEDIUM CLOUDS WITH EMBEDDED INTENSE TO VERY INTENSE CONVECTION LAY OVER CENTRAL ARABIAN SEA BETWEEN LATITUDE 14.5°N & 20.0°N AND LONGITUDE 63.0°E & 69.0°E. MINIMUM CLOUD TOP TEMPERATURE IS MINUS 93°C.

ASSOCIATED MAXIMUM SUSTAINED WIND SPEED IS 90 KNOTS GUSTING TO 100 KNOTS. THE ESTIMATED CENTRAL PRESSURE IS 966 HPA. SEA CONDITION IS LIKELY TO BE PHENOMENAL OVER EASTCENTRAL AND ADJOINING WESTCENTRAL & NORTHEAST ARABIAN SEA.

REMARKS:

THE MADDEN JULIAN OSCILLATION (MJO) INDEX IS CURRENTLY IN PHASE 4 WITH AMPLITUDE LESS THAN 1. IT WOULD MOVE ACROSS PHASE 4 DURING NEXT 2 DAYS. THEREAFTER, IT WOULD MOVE ACROSS PHASES 5 AND 6 DURING SUBSEQUENT 3 DAYS. HENCE, MJO IS LIKELY TO SUPPORT THE ENHANCEMENT OF CONVECTIVE ACTIVITY AND CYCLOGENESIS OVER THE ARABIAN SEA DURING THE SAME PERIOD.

SEA SURFACE TEMPERATURE IS AROUND 30-31°C OVER CENTRAL & ADJOINING SOUTH ARABIAN SEA AND DECREASE TO 28-30°C OVER NORTH ARABIAN SEA. THE CYCLONIC STORM "BIPARJOY" IS CURRENTLY IN A VERY FAVOURABLE ENVIROMENT.POSITIVE LOW LEVEL VORTICITY IS AROUND 300X10-6S-1TO THE SOUTH-SOUTHWEST OF THE SYSTEM CENTRE, LOW LEVEL CONVERGENCE IS ABOUT ABOUT 30X10-5S-1TO THE WEST OF THE SYSTEM CENTREAND UPPER LEVEL DIVERGENCE IS DECREASED AND IS ABOUT 20X10-5S-1TO THE SOUTH-SOUTHWESTOF SYSTEM CENTRE. WIND SHEAR IS MODERATE (15-20 KNOTS) OVER SYSTEM AREA AND IS REDUCED TO 05-15 KNOTS ALONG THE FORECAST TRACK.

CURRENTLY, THE SYSTEM IS MOVING NEARLY NORTHWARDS UNDER THE INFLUENCE OF 2 ACTIVE ANTICYCLONIC CIRCULATIONS, ONE LOCATED OVER WEST INDIA TO THE EAST-NORTHEAST OF SYSTEM CENTRE AND ANOTHER LOCATED OVER ARABIAN PENINSULAR AND ADJOINING WESTCENTRAL ARABIAN SEA TO THE WEST-NORTHWEST OF SYSTEM CENTRE. DUE TO THE VARIATION IN THE STRENGTH OF THESE ANTICYCLONIC CIRCULATIONS IN THE MIDDLE AND UPPER TROPOSPHERIC LEVELS AND DEPENDING UPON THE DOMINANCE OF ONE OF THESE ANTI CYCLONIC CIRCULATIONS OVER THE

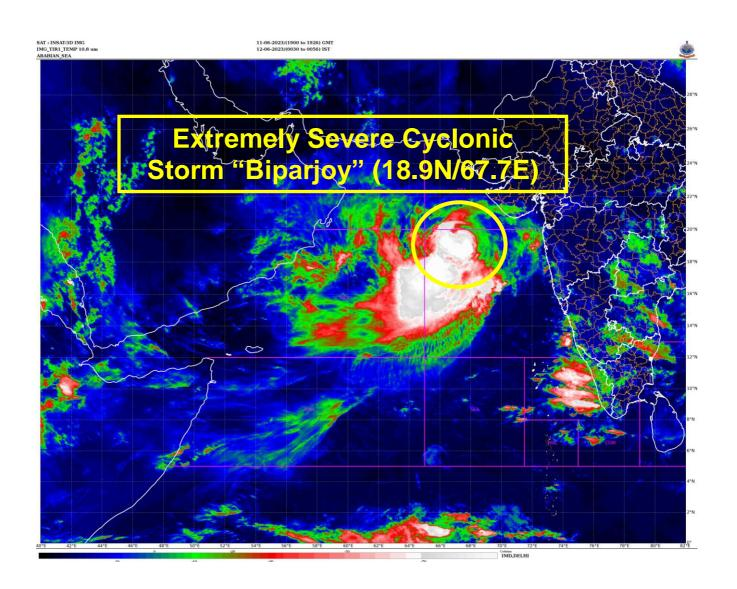
PERIOD OF TIME, THE SYSTEM HAS CHANGED PATH IN THE PAST AND ALSO, IT IS LIKELY TO CHANGE THE DIRECTION OF MOVEMENT ONCE FURTHER DURING THE FORECAST PERIOD. FURTHER, AS THE CYCLONE IS MOVING VERY CLOSE TO THE SOUTH OF THE UPPER TROPOSPHERIC RIDGE IN ASSOCIATION WITH THESE ANTICYCLONIC CIRCULATIONS, THE MOVEMENT OF THE SYSTEM HAS BEEN DOMINANTLY NORTHWARD. WHEN THE SYSTEM WILL APPROACH COAST, IT IS LIKELY TO EXPERIENCE LESSER OCEAN THERMAL ENERGY (40-50 KJ/CM²) AND DECREASE IN MIDDLE LEVEL HUMIDITY DUE TO DRY COLD AIR INTRUSION.

LATEST GUIDANCE FROM VARIOUS MODELS(NCUM-R, NCUM-G, NEPS, GEFS, ECMWF, IMD MME) INDICATE INTIAL NEAR NORTHWARDS MOVEMENT FOLLOWED BY GRADUAL NORTH-NORTHEASTWARDS MOVEMENT TOWARDS SAURASHTRA & KUTCH AND ADJOINING PAKISTAN COASTS. OVER THE PERIOD OF TIME. THOUGH, THERE HAS BEEN ALSO A CONCENSUS BUILT UP AMONG THESE MODELS INCIDCATING THE SYSTEM MOVEMENT TOWARDS SAURASHTRA & KUTCH AND ADJOINING PAKISTAN COASTS AND THEIR LANDFALL FORECSTS MARGINALLY VARRYING BETWEEN 67.7°E-68.6°E. BUT TIMING OF LANDFALL FORECSTS BY THESE MODELS ARE OF HIGH VARIATION AND MOST OF THESE MODELS SHOW LIKELY LANDFALL TIMING BETWEEN 0000-1000 UTC OF 15TH JUNE.

CONSIDERING ALL THE ABOVE, IT IS VERY LIKELY TO MOVE NEARLY NORTHWARD TILL 14TH MORNING, THEN MOVE NORTH-NORTHEASTWARDS AND CROSS SAURASHTRA & KUTCH AND ADJOINING PAKISTAN COASTS BETWEEN MANDVI (GUJARAT) AND KARACHI (PAKISTAN) AROUND by UTC OF 15TH JUNE AS A VERY SEVERE CYCLONIC STORM WITH MAXIMUM SUSTAINED WIND SPEED OF 125-135 KMPH GUSTING TO 150 KMPH.

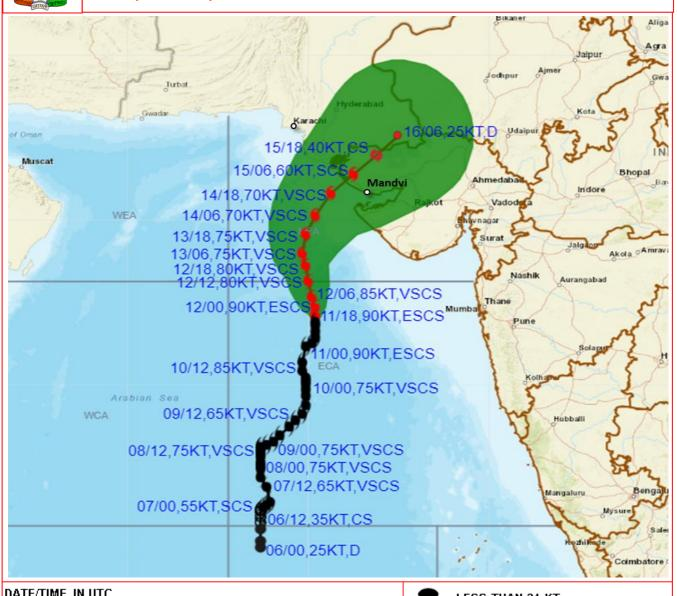
.

M. T. BUSHAIR SCIENTIST C RSMC NEW DELHI





OBSERVED AND FORECAST TRACK ALONGWITH CONE OF UNCERTAINITY OF EXTREMELY SEVERE CYCLONIC STORM "BIPARJOY" OVER EASTCENTRAL ARABIAN SEA BASED ON 1800 UTC (2330 IST) OF 11TH JUNE 2023.



DATE/TIME IN UTC IST=UTC + 0530

L: LOW PRESSURE AREA

WML: WELL MARKED LOW PRESSURE AREA

D: DEPRESSION (17-27 KT)

DD: DEEP DEPRESSION (28-33 KT) CS: CYCLONIC STORM (34-47 KT)

SCS: SEVERE CYCLONIC STORM (48-63KT)

VSCS: VERY SEVERE CYCLONIC STORM (64-89 KT)

ESCS: EXTREMELY SEVERE CYCLONIC STORM (90-119 KT)

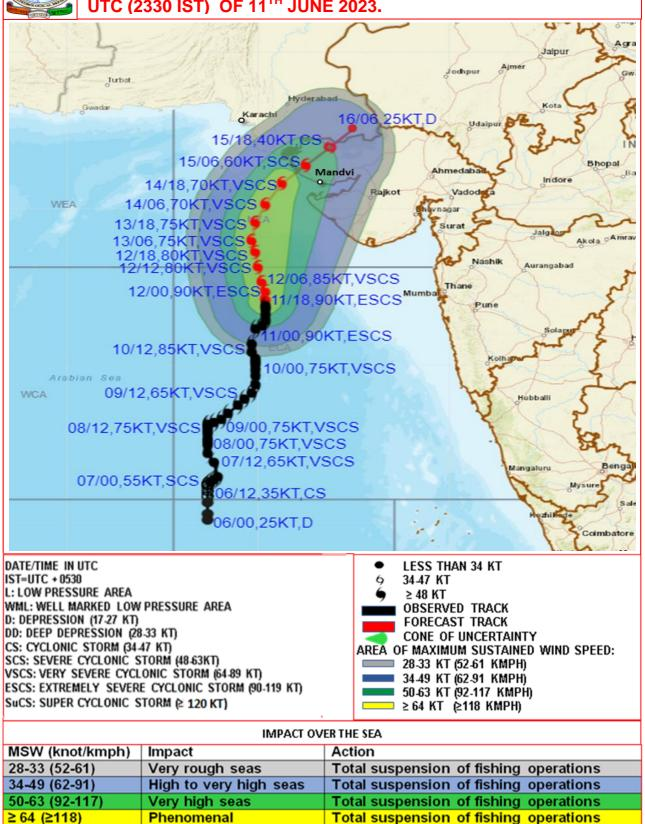
Sucs: SUPER CYCLONIC STORM € 120 KT)

•	LESS THAN 34 KT
9	34.47 KT
9	≥ 48 KT
	OBSERVED TRACK
	FORECAST TRACK
	CONE OF UNCERTAINTY

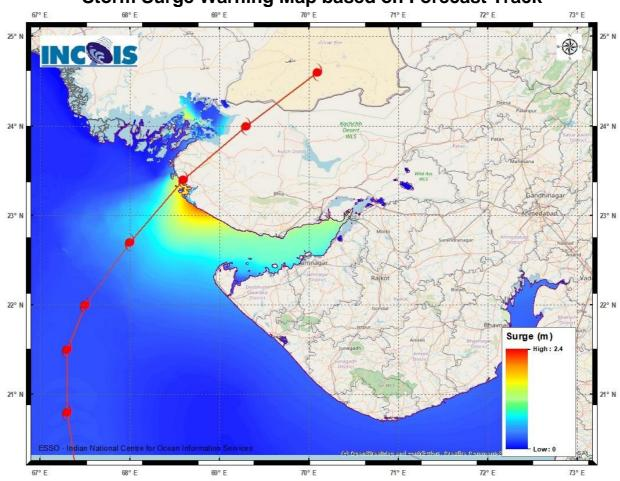
Forecast	DISTANCE(KM) AND DIRECTION FROM STATIONS					
Date and Time	PORBANDAR	DWARKA	JAKHAU PORT	NALIYA	KARACHI AIRPORT	
12.06.23/1800	260, WSW	270, SW	320, SSW	340, SSW	490, S	
13.06.23/1800	230, W	190, WSW	220, SSW	240, SW	370, S	
14.06.23/1800	200, NW	110, WNW	70, SW	90, SW	260, SSE	
15.06.23/1800	260, N	190, NNE	130, NE	110, NE	270, ESE	



OBSERVED AND FORECAST TRACK ALONGWITH QUADRANT WIND DISTRIBUTION OF EXTREMELY SEVERE CYCLONIC STORM "BIPARJOY" OVER EASTCENTRAL ARABIAN SEA BASED ON 1800 UTC (2330 IST) OF 11TH JUNE 2023.



Storm Surge Warning Map based on Forecast Track



Astronomical Tide on 15 th June 2023						
Station	Time (IST)	Height (m)				
Porbandar	09:37	2.61				
Navlakhi	13:38	7.54				
OKHA	11:36	3.74				
DEENDAYAL PORT (KANDLA)	13:02	6.79				

